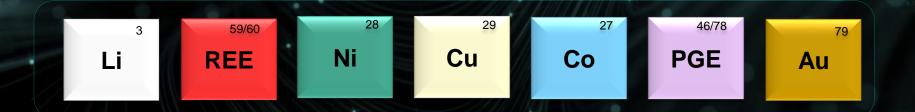


Lithium, Rare-Earths, Ni-Cu-PGE & Gold Exploration in Western Australia & Nevada



RE-LISTING PRESENTATION

05 October 2022

DISCLAIMER

This document has been prepared by **Voltaic Strategic Resources** Limited (formerly Eon NRG Limited) (ABN 66 138 145 114) and/or its affiliates (together, "Voltaic Strategic Resources Limited") for the exclusive use of the party to whom Voltaic Strategic Resources Limited delivers this document (the "Recipient"). The information contained in this document has been prepared in good faith by Voltaic Strategic Resources Limited. However, no representation or warranty, either express or implied, is made as to the accuracy, completeness, adequacy or reliability of the information contained in this document. This document. This document should not the matters described herein and accordingly no reliance may be placed for any purpose whatsoever on the sufficiency or completeness of such information as presented herein. This document should not be regarded by the Recipient as a substitute for the exercise of its own judgment and the Recipient should conduct its own due diligence in respect of the contents of this document. To the maximum extent permitted by law Voltaic Strategic Resources Limited, its directors, officers, employees, advisers, and agents disclaim any or all liability for any loss or damage which may be suffered by any person as a result of the use of, or reliance upon, anything contained within or omitted from this document.

This document has been prepared solely for informational purposes. This document does not constitute a prospectus and is not to be construed as a solicitation or an offer to buy or sell any securities, or related financial instruments, in any jurisdiction. The Recipient should not construe the contents of this document as legal, tax, accounting or investment advice or a recommendation. The Recipient should consult its own legal counsel, tax and financial advisors concerning any matter described herein. This document does not purport o be all-inclusive or to contain all of the information that the Recipient may require. No investment, divestment or other financial decisions or actions should be based solely on the information in this document. The distribution of this document may be restricted by law in certain jurisdictions. The Recipient and any other persons who come into possession of the document must inform themselves about, and observe, any such restrictions.

CAUTIONARY STATEMENT REGARDING VALUES & FORWARD-LOOKING INFORMATION

The figures, valuations, forecasts, estimates, opinions and projections contained herein involve elements of subjective judgment and analysis and assumption. Voltaic Strategic Resources Limited does not accept any liability in relation to any such matters, or to inform the Recipient of any matter arising or coming to the company's notice after the date of this document which may affect any matter referred to herein. Any opinions expressed in this material are subject to change without notice, including as a result of using different assumptions and criteria. This document may contain forward-looking statements. Forward-looking statements are often, but not always, identified by the use of words such as "seek", "anticipate", "believe", "plan", "expect", and "intend" and statements than an event or result "may", "will", "should", "could", or "might" cocur or be achieved and other similar expressions. Forward-looking information is subject to business, legal and economic risks and uncertainties and other factors that could cause actual results to differ materially from those contained in forward-looking statements. Such factors include, among other things, risks relating to property interests, the global economic climate, commodity prices, sovereign and legal risks, and environmental risks. Forward-looking statements are based upon estimates and opinions at the date the statements are made. Voltaic Strategic Resources Limited undertakes no obligation to update these forward-looking statements for events or circumstances that occur subsequent to such dates or to update or keep current any of the information contained herein. The Recipient should not place undue reliance upon forward-looking statements. Any estimates or projections as to events that may occur in the future (including projections of revenue, expense, net income and performance) are based upon the best judgment of Voltaic Strategic Resources Limited from information available as of the date of this document. There is no guarantee that any of these est

This material must not be copied, reproduced, distributed or passed to others at any time, in whole or in part, without the prior written consent of Voltaic Strategic Resources Limited.

COMPETENT PERSON'S STATEMENT

The information in this report that relates to Exploration Results is based on and fairly represents information independently reviewed by Mr Paul Dunbar. Mr Dunbar is a Principal of Valuation & Resource Management Pty Ltd and is a member of both the Australasian Institute of Mining and Metallurgy and the Australasian Institute of Geoscientists. Mr Dunbar has sufficient experience of relevance to the styles of mineralisation and types of deposits under consideration, and to the activities undertaken to qualify as a Competent Person as defined in the 2012 Edition of the Joint Ore Reserves Committee (JORC) Australasian Code for Reporting of Exploration Results, Mineral Resources and Ore Reserves. Mr Dunbar consents to the inclusion in this report of the matters based on information in the form and context in which they appear.

OVERVIEW

Active peers in the region

HASTINGS Technology Metals Limited

DREADNOUGHT

Red Dirt

KINGFISHERMINING

ANTHANEIN RESOURCES

Minerals 260

Li 3



Nevada

Project

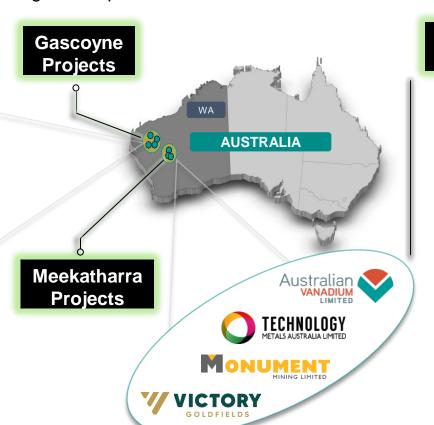
Ni



Co



- → Strategically located Critical Metals portfolio (> 1,400 km²) with prospective geology and significant optionality
 - Gascoyne, Western Australia: Emerging Critical Metals (REE, Li, Ni-Cu-Co-PGE) province
 - Meekatharra, Western Australia: Established gold district with two world-class vanadium development projects underway
 - Nevada, USA:
 Ni-Cu-Co project containing formerly producing Co mine
- → Active neighbours (see below), with recent Li, REE and Au discoveries along strike from VSR's tenure
- → Accomplished corporate and technical team with extensive experience in REE and other Critical Minerals
- → **Growth potential** low Enterprise Value, leveraged to exploration success



Tenements vastly under-explored for Critical Metals

Red Dirt Metals' 'Yinnietharra Lithium' (23m @ 0.98%, Li₂O)

Kingfisher Mining: Micks Well REE project (5m @3.5% TREO)

Dreadnought Resources
Mangaroon REE project
(33m @ 2.5% TREO)







Experienced Corporate & Technical Team

Proven Discovery and Corporate Track Record



John Hannaford | Chairman

BCom, CA, FFin

John is an experienced corporate executive with extensive experience in the ASX resources sector as a Corporate Advisor, Executive, Chairman, company promoter and investor. He is a qualified Chartered Accountant and Fellow of the Securities Institute of Australia, and has been principal of an AFSL holder, responsible for new listings and mergers and acquisitions. He also brings experience in ASX financing, IPOs and RTOs.



Lachlan Reynolds | Non-Exec. Director BSc (Hons), MAusIMM, MAIG

Lachlan has a strong geological background with more than 25 years involvement in mineral exploration, project development and mining. He has worked with major mining groups including WMC in gold, nickel, copper and uranium projects covering a number of different regions. Over the last 10 years Lachlan has served as an executive and senior manager for a number of ASX listed companies, including as MD and is currently the MD of Mt Monger Resources Limited (ASX:MTM).



Michael Walshe | Chief Executive Officer

B.Eng. (Hons) Chem., MIEAust CPEng, MBA (Finance), MAusIMM

Michael has over 15 years of international experience in engineering, operations, technology commercialisation, and project development across the minerals, chemicals, and renewable energy sectors. Prior to Voltaic Strategic Resources, Michael spent 10 years with Metso Outotec, in various technical and senior management roles, covering all major commodities including lithium, rare earths, gold, and base metals. Michael has extensive expertise in process design, metallurgical flowsheet development, and structuring project finance packages for junior miners via export credit funding.



David Izzard | Non-Exec. Director BBus, CPA, MBA, MSc, GAICD

David is a highly experienced Executive and Non-Executive Director with extensive skills in all aspects of financial and commercial management at a senior executive level in both listed and unlisted companies. He has been instrumental in the formulation of joint ventures and distribution agreements, and steering companies through successful capital raising, IPOs and trade sale.



Simon Adams | CFO & Company Secretary B.Bus., M. Acc.

Simon has over 25 years of experience with listed (ASX and NASDAQ) and private companies in Australia where he has filled various executive roles across a range of industries including mining, aquaculture, finance and most recently in the upstream energy sector. He has experience in the areas of corporate and financial management, corporate compliance and business development. Simon is a member of the Governance Institute of Australia.



Claudio Sheriff-Zegers | Exploration Manager
BSc Minerals Exploration and Mining Geology, MAusIMM

A highly experienced geologist, Claudio discovered Asra Minerals' (ASX:ASR) Yttria REE and Critical Minerals deposit and was involved in Northern Minerals' (ASX:NTU) Browns Range Wolverine HREEs discovery.

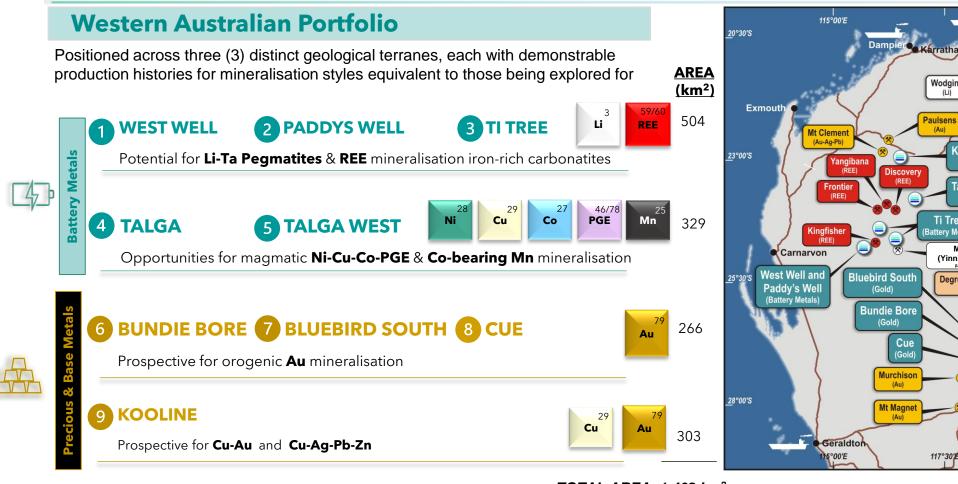
His expertise of mineralised systems throughout Australia, Indonesia and Chile covers target generation and systematic ranking, exploration and discovery through to resource drill-out, across a wide range of deposit types incl. REE and Critical Minerals, high-grade narrow vein Au, epithermal Au, structural Cu-Au, base metals, VMS, BHT, and IOCG/ISCG.

VOLTAIC STRATEGIC RESOURCES **OWNERSHIP (UNDILUTED)** Advisors, 3% Other Shareholders, 21% **Directors & Capital Raising** Management, 6% Investors, 49% 3rd Party Vendors, 21%

CORPORATE SNAPSHOT

CAPITAL STRUCTURE	UNITS	VALUE
Shares on Issue (Total)	М	420.18
24 Month Escrow	М	81.95
12 Month Escrow	М	31.80
Free Float	М	306.43
Free Float (Percentage)	-	73%
Options on Issue (Unlisted)	М	201.0
Market Cap. (at \$0.020/share on listing)	A\$M	8.40
Enterprise Value at Listing	A\$M	3.82

AMBITION: DISCOVER NEW BATTERY AND/OR PRECIOUS METALS DEPOSITS



TOTAL AREA 1,402 km²

Kathleen Valley

122°30'E

Voltaic Strategic Resources Project Mine/Deposit

Major Highway/Road

25°30'S

28°00'S

Marble Bar

(Pb-Cu-Zn-Ag-Au

Plutonic

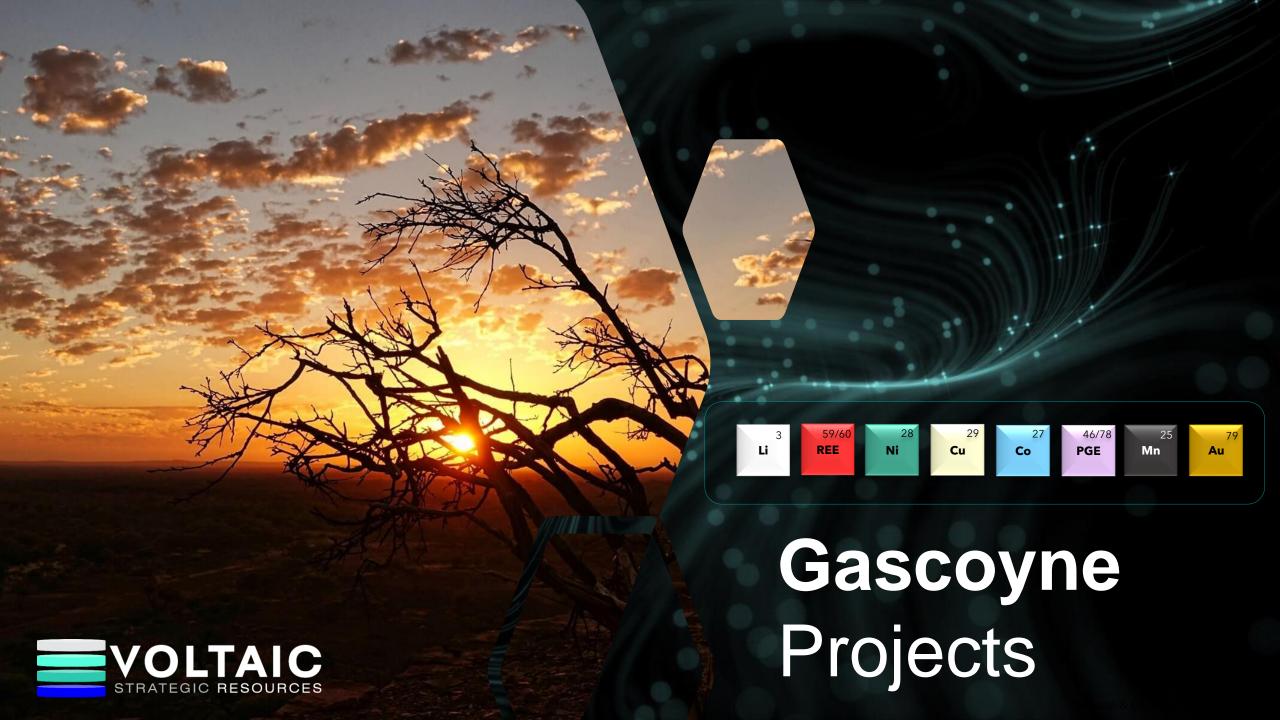
Gabanintha

Talga & Talga West

(Yinnietharra) Li

Degrussa (Monty)

Mt Magnet



GASCOYNE PROJECTS

REE

Cu

Co

46/78 **PGE**

Mn



Emerging **Critical Metals** province:

RARE EARTHS

- Hastings Yangibana REE project
- **Dreadnought: Mangaroon REE prospect**
- Lanthanein Resources: Gascoyne REE prospect
- Kingfisher: Micks Well, Kingfisher & Yinnietharra REE prospects
- Minerals-260: Tim Goyder-backed acquisition of ~4,000km² of ground abutting out Ti Tree project (acquired for A\$15.5M)

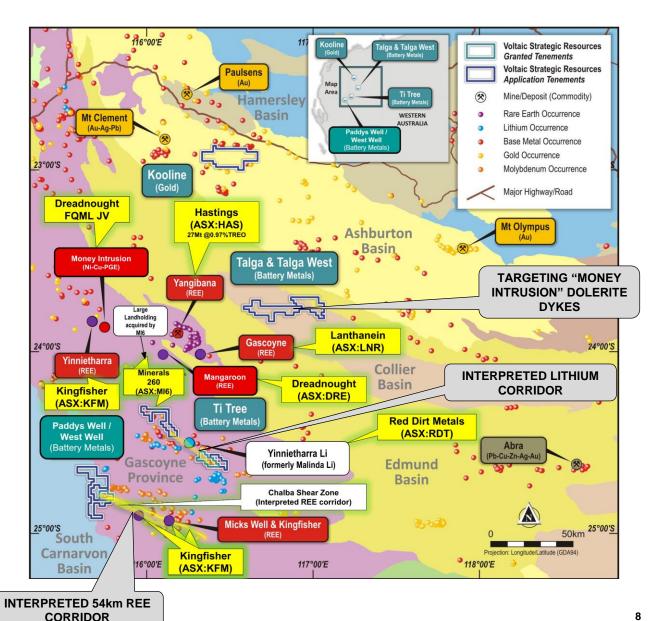
LITHIUM

- Red Dirt Metals Yinnietharra (formerly 'Malinda') Li project (23m @ 0.98%, 2m @ 1.71% & 1m @ 2.0% Li₂O) (acquired for A\$25M from **Electrostate Ptv Ltd)**
- Contiguous to VSR Ti Tree Project interpreted lithium corridor
- Potential for WA's next Lithium district

Ni-Cu-Co-PGE

Dreadnought / First Quantum 'Money Intrusion' (1.2% Ni, 0.6% Cu & 4.7g/t Pd-Pt) [Talga / Talga West Project - targeting dolerite dyke intrusions analogous to the Money Intrusion)]





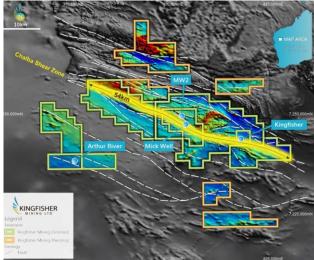
GASCOYNE: Emerging REE province

RARE EARTH DISCOVERIES

- Hastings Yangibana REE project (27 Mt @ 0.97% TREO)
- Dreadnought: Mangaroon REE (33m @ 2.5% TREO)
- Kingfisher: Micks Well, Kingfisher & Yinnietharra REE (5m at 3.45% TREO with 0.65% Nd+Pr incl. 3m at 5.21% TREO with 0.98% Nd+Pr [MW2 target])
- Lanthanein: Gascoyne REE (Rock chips up to 21% TREO (3.6% Nd+Pr)

INTERPRETED REE TARGET CORRIDOR

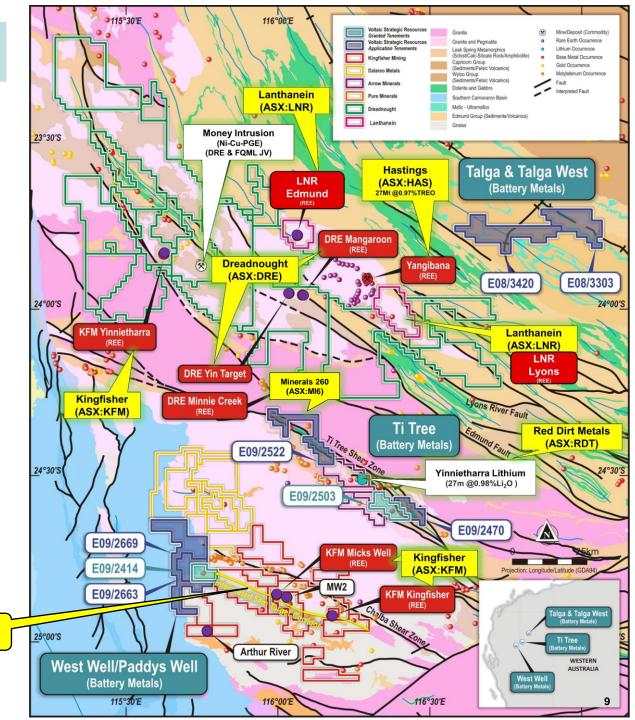
 Kingfisher: 54m interpreted corridor (including MW2 target) along strike from Paddys Well/West Well



INTERPRETED 54km REE CORRIDOR

REE





GASCOYNE: Emerging REE province



Yangibana REE-rich ironstones



HASTINGS, YANGIBANA

8 years of metallurgy to 'crack' the monazite code

Project construction underway

Long lead equipment ordered

27 Mt @ 0.97% TREO with 0.33 Nd+Pr%



Unique REE minerology (see next slide)

- Significant NdPr upgrade from flotation
- High value concentrate
- World-class in terms of OPEX and CAPEX



Dreadnought Resources
Outcropping Ironstones



Preliminary results (YIN TARGET):

• 33m @ 2.5% TREO from 1m,
incl.10m @ 6.3% TREO from 11m

Kingfisher Mining Outcropping Ironstones



Preliminary results (MICKS WELL):

• 5m at 3.45% TREO with 0.65%
Nd+Pr incl. 3m at 5.21% TREO with
0.98% Nd+Pr

Lanthanein Resources
Outcropping Ironstones



Preliminary results (LYON):

 Rock chips up to 21% TREO (3.6% Nd+Pr)

Voltaic's Paddys Well Outcropping Ironstones within project area





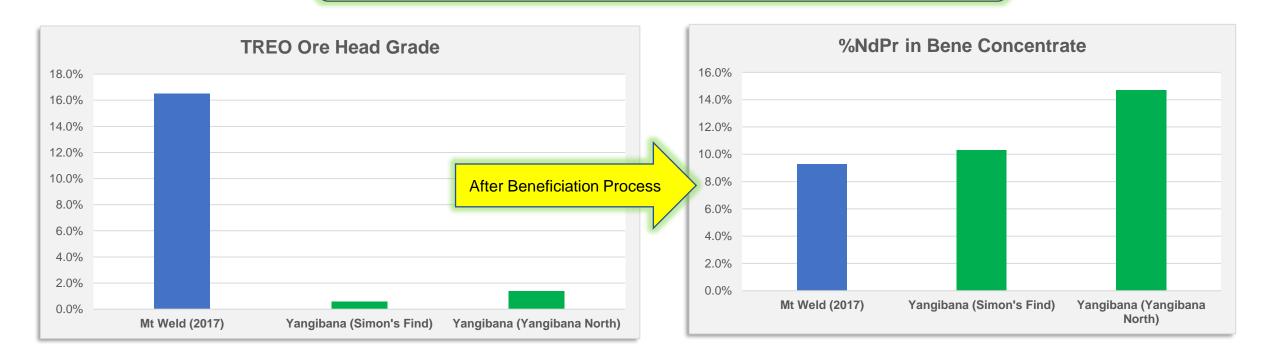


What is Unique About Yangibana?



- Grade is NOT king head grade doesn't tell the full picture
- Unique minerology Significant NdPr upgrade from flotation → High value concentrate
- World-class in terms of OPEX and CAPEX
- Recently received strategic investment from Wyloo Metals (Andrew Forest)

Compare to the world-class Mt Weld REE Deposit (Lynas)



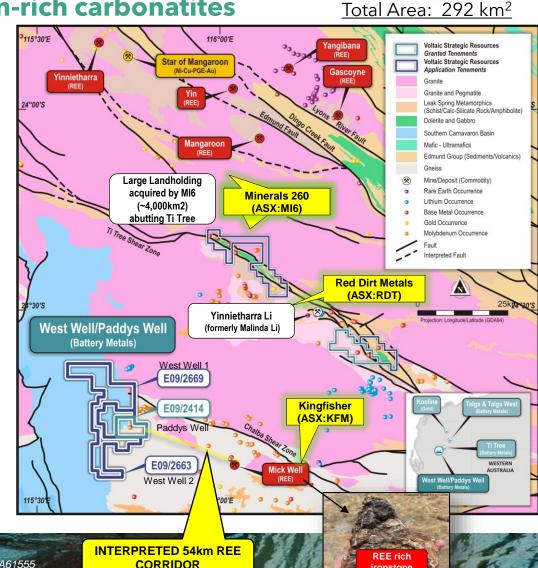
1./2. WEST-WELL / PADDYS WELL PROJECT





Potential for REE mineralisation hosted in iron-rich carbonatites

- Three tenements (292 km²) located 200 km east of Carnarvon
- Historical) drillholes (by Uranium explorers in 1990s) with elevated REE results*
 - Drillcore located by Voltaic on maiden field trip
 - Highly anomalous REE values across numerous intercepts
 - Majority near-surface, with very healthy widths
 - These oxide and primary REE target zones provide immediate shallow drilling opportunities
 - Additionally, elevated PGE's noted
 - Validation of the historical results in progress
- REE discoveries in the Gascoyne Province are commonly located close to major crustal boundaries & contained within iron-rich carbonatites
 - Outcropping ironstones identified within project area.
 - Rockchip samples taken by VSR and will be tested ASAP
 - Numerous geophysical anomalies (magnetic and radiometric (Th) identified - could represent iron-rich carbonatite dykes.





* Source: WAMEX Report A61555

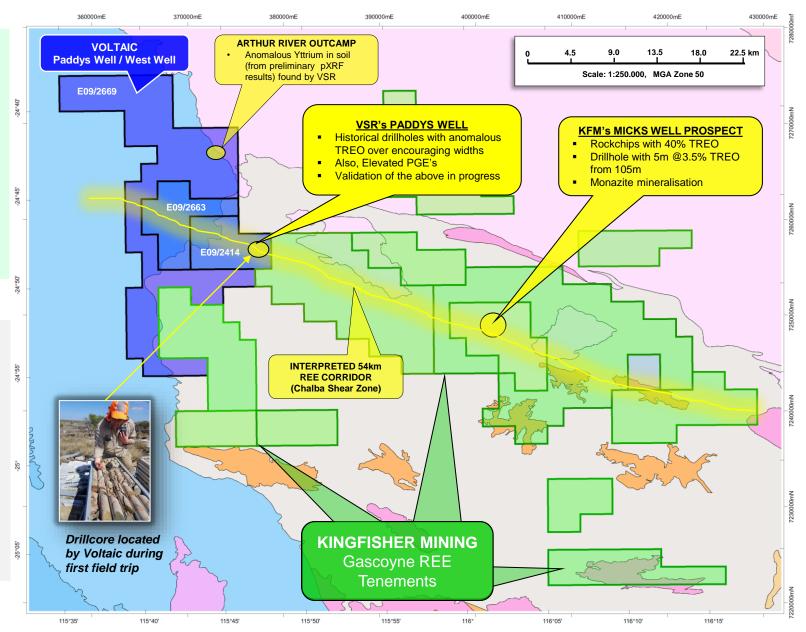
Neighbour KFM's 'Gascoyne REE' Project & Historical Drillholes within VSR's Ground

KINGFISHER (KFM)'S GASCOYNE REE PROJECT

- Prospective WNW crustal-scale corridor deemed a conduit for REE-rich carbonatite intrusions
 - VSR's tenements also overlay this corridor
- Latest drilling at KFM's Micks Well → high grade REE intercepts, incl:
 - 5m @ 3.45% TREO with 0.65% NdPr, incl. 3m @ 5.21% TREO with 0.98% NdPr
 - Clay horizon with 24m at 2345 ppm TREO
 - Monazite mineralisation confirmed

HISTORICAL DRILLING WITHIN VSR's E09/2414

- Highly anomalous REE values across numerous intercepts
 - Validation of results in progress
 - Majority near-surface, with encouraging widths
 - Immediate shallow drilling opps. for Voltaic
- Also elevated PGE's in drillcore
 - Validation of results in progress





Source: KFM ASX Announcement 30/08/2022 WAMEX Report A61555

WEST-WELL / PADDYS WELL - RECENT FIELD RECONNAISSANCE (Q3 2022)

Numerous outcropping ironstone rocks found - potentially prospective for REEs

Historical drillcore (from Paddys Well) with elevated REE found in the field

Encouraging Yttrium levels observed along reconnaissance pXRF survey lines (+ve for REEs)





Significant TREO values from historical drillcore with encouraging widths

Majority near-surface

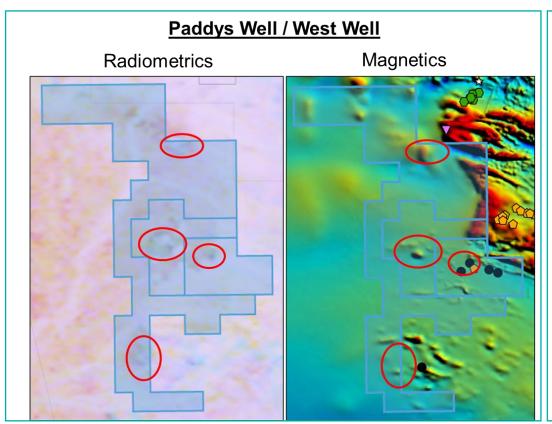



Reference Cameco Annual Report 1999 (WAMEX A61566)

GEOPHYSICAL ANOMALIES - WEST WELL/PADDYS WELL VS DRE



- REE discoveries in the Gascoyne are located in close proximity to major crustal boundaries & are associated with carbonatite intrusions
- Carbonatite intrusions have distinctive magnetic and radiometric coincident signatures
 - Mag/radiometric coincident anomalies identified within Paddys Well / West Well
 - Example also shown from Dreadnought's Mangaroon / Yin prospect where highly anomalous REE's have been found







3. TI TREE PROJECT



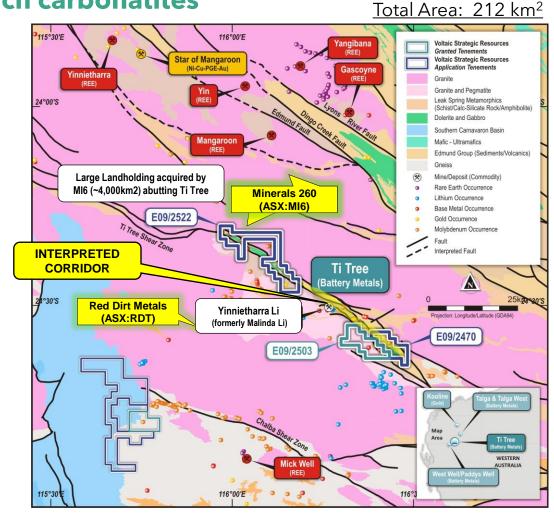






Potential for Li-Ta Pegmatites & REE in iron-rich carbonatites

- Comprises three exploration licences covering an area of 212 km² & located 260 km north-east of Carnaryon
- Interpreted to reside within a prospective corridor of **lithium-bearing pegmatites** where recent exploration efforts have discovered the Yinnietharra (formerly 'Malinda') Li project*).
 - Acquired by Red Dirt Metals (ASX:RDT) for A\$25M
 - Excellent drill intercepts including: 23m @ 0.98%, 2m @ 1.71% & 1m @ 2.0% Li₂O)
 - Voltaic's ground is along strike both NW and SE of Malinda and includes the granite contact extensions (see following slides for more details)
- New Neighbour Minerals-260: Tim Goyder-backed acquisition of ~4,000km² of ground abutting out Ti Tree project (acquired for A\$15.5M)
- 50 km south of the Hastings Yangibana REE project (21.0 Mt at 1.17% Total Rare Earths Oxides (TREO)
- Tenements are also prospective for REEs, Base Metals (Cu, Pb, Zn), Uranium and Gold



3. TI TREE PROJECT







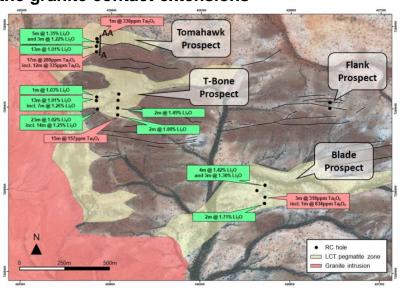


Neighbouring 'Yinnietharra Lithium' Project (Recently acquired by Red Dirt Metals for A\$25M)

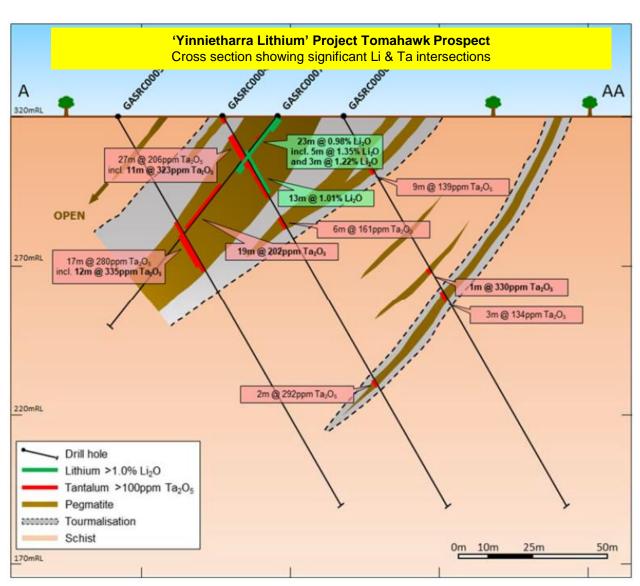
- Arrow Minerals <u>drilled 11 out of 30 planned holes in 2017</u>, hitting 23m @ 0.98% Li₂O, but never followed up due to focus on gold and sold the Malinda project to a private group (Electrostate).
- Project acquired by Electrostate (100% in Aug 2022), who completed a further 34 holes, hitting several large pegmatite intercepts with spodumene confirmed present.
- Subsequently acquired by Red Dirt Metals for A\$25M (Ref announcement ASX:RDT, 12.09.2022, "Yinnietharra Lithium Project")
- Voltaic's ground is along strike both NW and SE of Malinda and includes the granite contact extensions



Rock chip collected from Malinda Li project area **grading** 3.77% Li₂O



Numerous prospects – only partially drill tested by Arrow/RDT

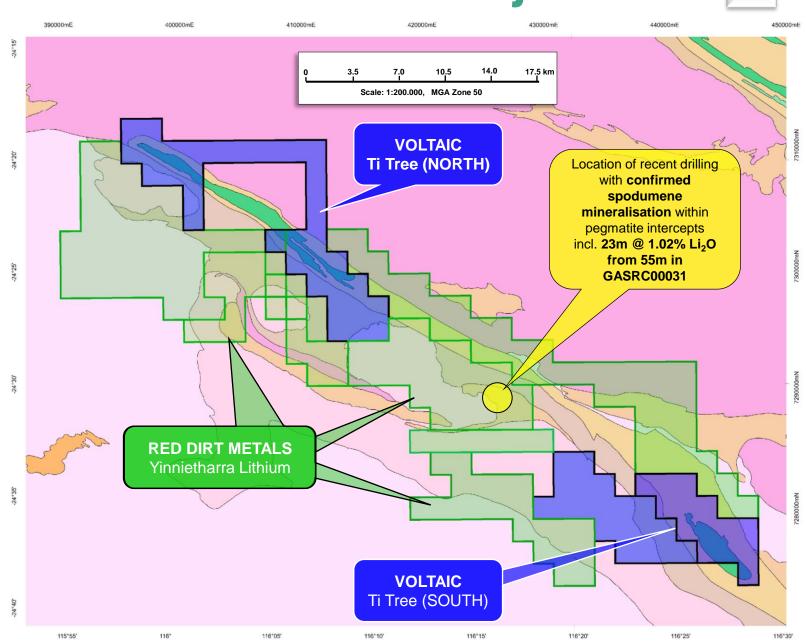




Neighbouring RDT's 'Yinnietharra Lithium' Project

Li 3

- Highly prospective LCT-bearing corridor of metasediments forming a contact with a granite intrusive, trending in a NW orientation for ~50km
 - VSR's tenements also overlay this granite/greenstone contact zone
 - Anomalous Li-Cs-Ta results observed within VSR's ground from historical stream survey
- Very limited exploration to date within RDT's tenure - only 34xRC holes completed within 4 km² area
- The right chemistry significant intervals of near-surface mineralisation drilled with spodumene-bearing pegmatites intersected from surface
- No depletion of Li from surface within the shallow weathering profile → younger pegmatite than others in WA → potential low strip-ratio ore (positive economics)
- To date, 5 mineralised pegmatites have been delineated (at least 1,500m L, 36m W, 100m D from surface). Significant intervals:
 - 16m @ 0.95% Li₂O from 14m in GASRC0041
 - 26m @ 0.95% Li₂O from 0m in GASRC0071
 - 23m @ 1.02% Li₂O from 55m in GASRC00031





3. TI TREE PROJECT





Identified LCT pegmatite target area

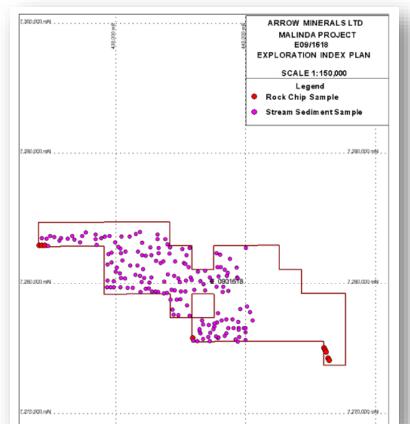


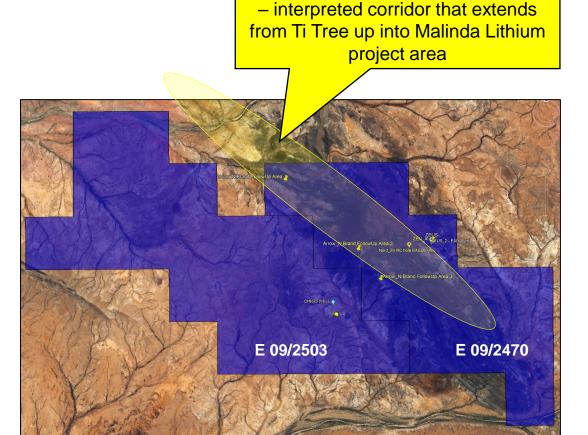


Prior explorer's stream sediment survey within Voltaic Ti Tree project ares:

- Strong correlation ID'd amongst the LCT pegmatite pathfinder elements (Li-Cs-Ta + Be, Rb, Nb, Sn), successfully identifying several multi-point anomalies.
- Elevated Li and Cs close to eastern granite contact
- Rock chip samples show progressive enrichment towards granite contact
- Consulting geochemist concluded that the tenement had significant potential to host an LCT pegmatite

Despite this, no follow up undertaken and ground surrendered in 2020







3. TI TREE PROJECT

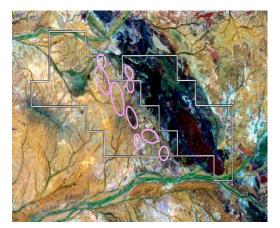


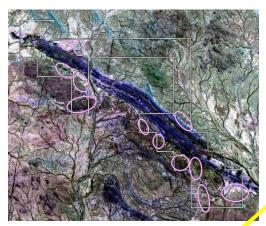




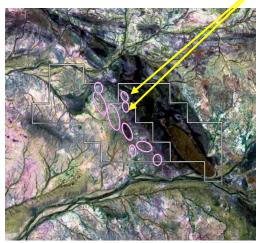


Recent Spectral Alteration Survey Targeting Pegmatites: Identified 21 Priority Targets











Example of Target 20/21

Numerous Outcropping Pegmatites noted from satellite imagery

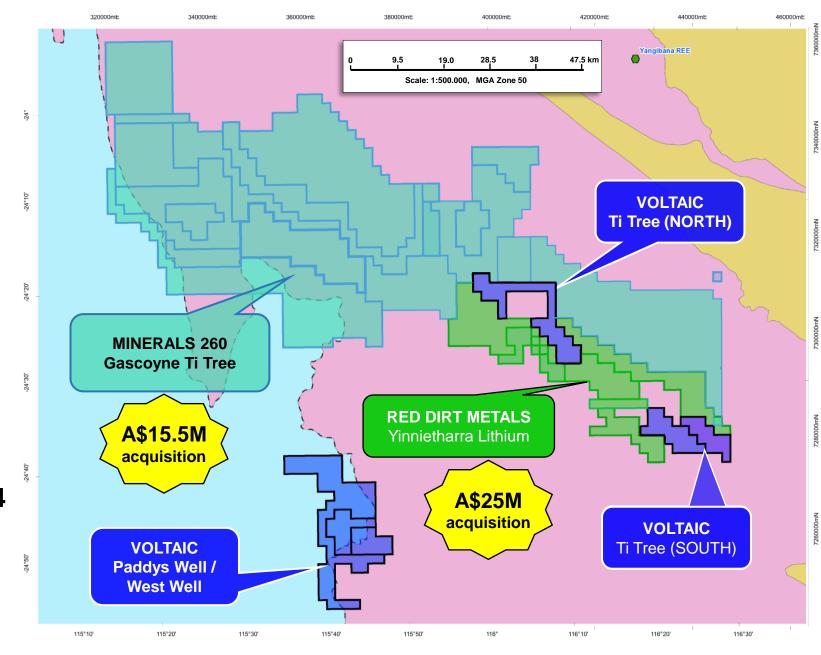




Regional Hotspot - More High-Value Neighbouring Acquisitions

SIGNIFICANT VALUATIONS FOR NEARBY TENURE

- Minerals-260 (ASX:MI6): Tim
 Goyder-backed acquisition of
 ~4,000 km² of ground abutting
 Voltaic's Ti Tree project (acquired
 for A\$15.5M)
 - Also called "Ti Tree" project
 - Multiple REE, lithium, base metal and gold targets
- Red Dirt Metals Yinnietharra Li project (acquired for A\$25M)
- A\$40.5M of acquisitions in last 4 weeks





RECENT (Q3 2022) FIELD RECONNAISSANCE AT TITREE Numerous outcropping ironstone rocks & pegmatites found and sampled Potentially prospective for REEs & **Lithium respectively**

4. / 5. TALGA / TALGA WEST









PGE

Total Area: 330 km²



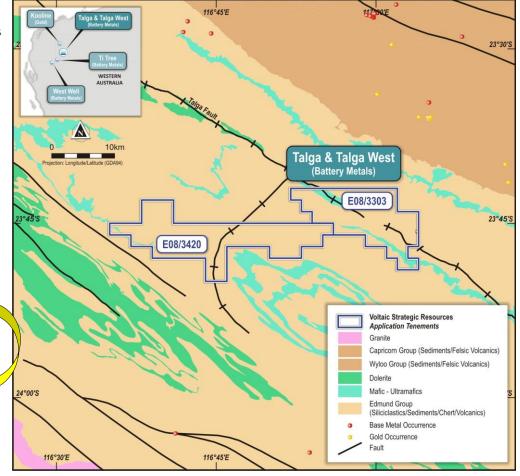
Opportunities for magmatic Ni-Cu-PGE mineralisation & Co-bearing Mn

Comprises a two ELA's covering 330 km² & located 350 km north-east of Carnarvon

- Covers the north-western extent of the Edmund Basin (Ashburton Basin) & is underlain by rocks
 of the Capricorn Orogen, a major tectonic zone between the Archaen Yilgarn and Pilbara
 Cratons.
- Contains the 'Talga Fault Zone' (TFZ), major NW-SE trending litho-structural contact that has shown historical potential for both magmatic Ni-Cu-Co-PGE and cobalt-bearing manganese mineralisation.
- Previous exploration identified anomalous Mn and Co mineralisation along the TFZ which is associated with a dolomitic unit parallel to the TFZ.
- Prior VTEM survey identified numerous targets never drill tested
- Historical sampling (limited), ID'd anomalous Ni-Cu-Co mineralisation associated with a large dolerite-gabbro dyke.
 - Same geophysical signature as Dreadnought/First Quantum's Money Intrusion (Mangaroon project)
 - Money intrusion: gossanous outcrop identified at Mangaroon > Ni-Cu sulphides found > →caught the attention of <u>First Quantum</u> > potential for world-class Ni-Cu deposit akin to Jinchaun Ni-Cu-PGE deposit in China (500 Mt @ 1.2% Ni, 0.7% Cu, 0.4 g/t PGE)

Magnetics (GSWA) over Talga/Talga West





6. KOOLINE PROJECT



29 **Cu** 47 **Ag** 82 **Pb**

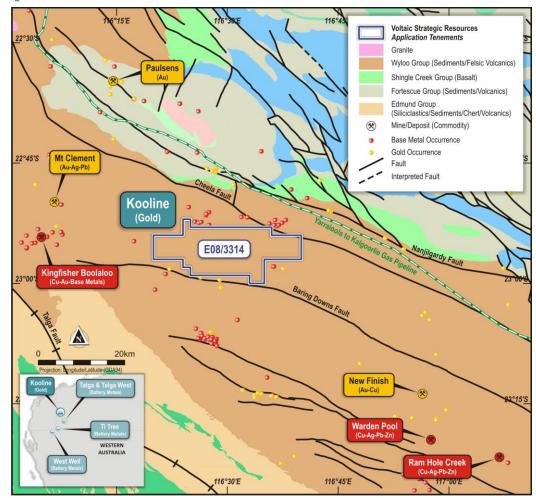
30 **Zn**

Total Area: 303 km²



Potential orogenic Cu-Au and Cu-Ag-Pb-Zn deposits

- Single ELA (303 km²) and is located ~350 km north-east of Carnaryon in Western Australia
- Paulsens Gold Mine, owned by Northern Star Resources (NSR), is 40 km north of the project, & has produced over 900k Oz of Au since 2005.
 - Previously identified as a high priority target area by NSR
- Lies within the W-NW trending regional Wyloo anticlinal dome, which is prospective for mesothermal, orogenic Au deposits, such as Paulsen deposit, which has mineralisation within structurally controlled quartz veins.
- Historical surface sampling & subsequent shallow drilling by NSR identified gold anomalism, which was not followed up
- Neighbours Kingfisher Mining and Cazaly Resources have had recent exploration success (Boolaloo and Ashburton Projects, respectively





MEEKATHARRA PROJECTS



119°00'E

26°30'S

118°30'E

Paddy's Flat

Mickey Doolan

Bluebird South

(Gold)

Maid Marion

Five Mile Well

Bluebird

Meekatharra

Prolific Gold & Critical Metals region:

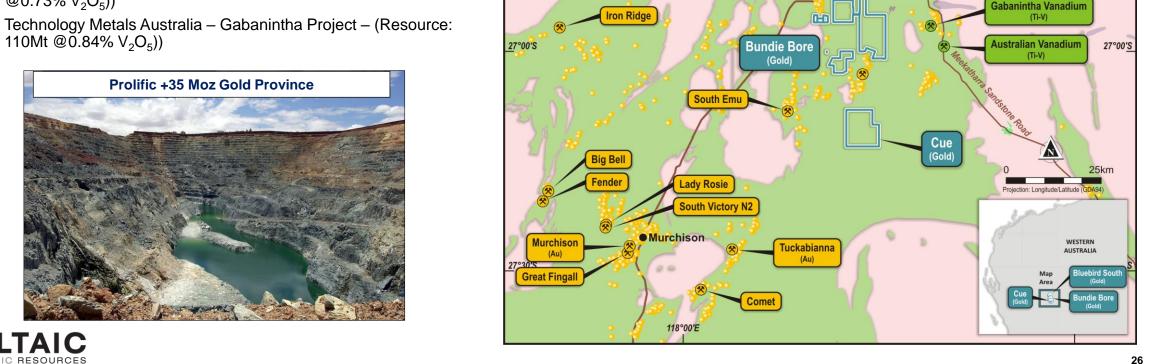
GOLD - PROLIFIC +35 Moz PROVINCE

- Westgold Bluebird (1.8 Mtpa) & Tuckabianna Mills (1.4 Mtpa) within trucking distance
- Paddys Flat, Bluebird, South Emu, Triton, Big Bell, Comet mines: +270 koz Au/a
- ~ 150km from Mt Magnet (60 Mt @1.69 g/t Au) & Murchison Gold Mines (89 Mt @2.18 g/t Au)

VANADIUM-TITANIUM – EMERGING DISTRICT

- Australian Vanadium Namesake Project (Resource: 239Mt $@0.73\% V_2O_5))$
- 110Mt @ $0.84\% V_2O_5$))





Voltaic Strategic Resources Granted Tenements Voltaic Strategic Resources

Youanmi Terrane Greenstones

Application Tenements

Yilgarn Craton Granties Yerrida Basin

Mine/Deposit (Commodity)

Gold Occurrence

Major Highway/Road



Highly Mineralised Neighbours



- Westgold

- Bluebird (1.8 Mtpa) & Tuckabianna Mills (1.4 Mtpa) within trucking distance
- Paddys Flat, Bluebird, South Emu, Triton, Big Bell, Comet mines: +270 koz Au/a

- Monument Mining

- Burnakura Pit & Mill (381k oz Au historic Resource) ~ 2km from Bundie Bore
 - -Recent drilling: 4m @32g/t Au from 218m (including 1m @71.8g/t Au from 219m).
 - -Visible gold observed in RC chips (reference)

- Monument Mining / Odyssey Gold JV

- Recent bonanza Gold drill hits at Tuckanarra:
 - -4m @54 g/t Au from 124 m, 30 m below historical hole (10m @4.8 g/t) at historic Maybelle pit, which was mined in the early 1990s (<u>reference</u>)
 - -Visible gold observed in RC chips

VOLTAIC PROJECTS

Bluebird South

Bundie Bore

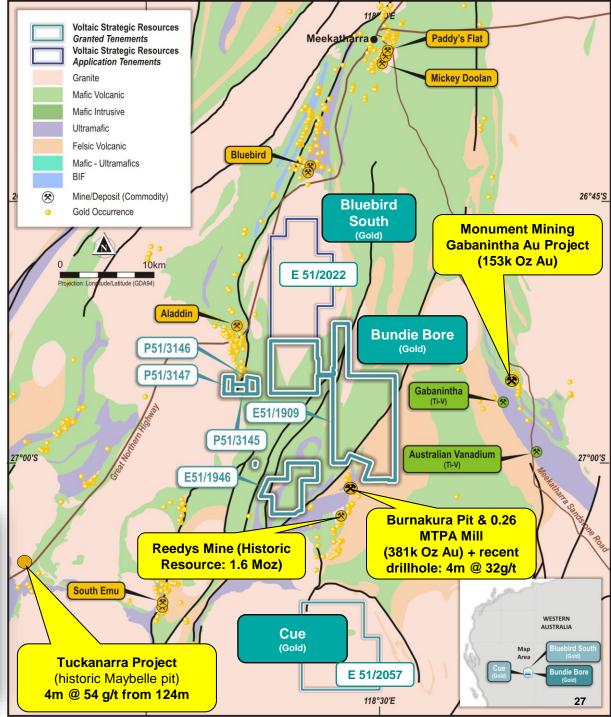
Cue













NEVADA PROJECT














Past-producing Co, Ni, Au, Ag, Pb region on the doorstep of Tesla's gigafactory in Nevada

- The Company pegged 860 acres (3.4 km²) of mineral claims in 2018 in the highly prospective Stillwater Hills, Nevada, including the historic Gilbert Nickel/Cobalt mine.
- Exploration targets were selected based on their proximity to a historical Cobalt mine (Lovelock) and based on three separate ground assessment programs that were carried out by VSR.
- The project area remains largely untested and is prospective for Ni, Cu, Co and Au. A 2019 testing program identified high Ni values with anomalous values of associated minerals.
- Neighbour Global Energy Metals Limited recently intersected Ni-Cu-Co mineralisation with phase one drilling at their Lovelock mine property (0.23% Ni, 0.64% Cu, 0.088% Co)
- The next phase of exploration will entail systematic field work and sampling of the limestone host rock and identification of offset prospective unpegged acreage.



SUMMARY OF NEXT STEPS

Oct. 2022

Listing



Ti Tree Lithium / REE

Paddys Well REE

Meeka Gold & Base Metals

Other Projects

+3 Months

Field Reconnaissance & Geophysics



Field reconn. program underway, helicoptersupported follow-up (if deemed required), database assets, geophysics, target ranking, heritage / native title agreements, lodge POWs

> Follow up anomalous Au results, investigate base metal potential

> > Assessment of historical results, database assets

+6 Months

Preliminary Drill Testing



+9 Months

Follow Up
Targeting



Systematically improve understanding

+12

Months

Further Value

Creation

Systematically improve understanding

Drill test priority targets

Heritage survey / native title tasks

Drill test priority REE & Li targets

Field reconn., database assets, geophysical targeting, target ranking

Field reconn., geophysics, target ranking

Heritage / native title

agreements, lodge

POWs



SUMMARY

- ✓ Exposure to booming battery metals markets
- ✓ World's most investible jurisdictions (WA & Nevada)*
- ✓ Large landholding in under-explored areas
- ✓ Within and proximal to prolific geological belts
- ✓ Close to / along strike from recent discoveries
- √ 100% project ownership: new ground in WA + existing ground in Nevada
- Low valuation entry point (2¢/share listing price, low EV)
- Experienced corporate team with successful IPO track record





^{#1} Western Australia:



 ^{#3} Nevada, USA



CONTACT

John Hannaford

+61 (08) 6245 9821 John.Hannaford@VoltaicResources.com

Michael Walshe

+61 (08) 6245 9821 Michael.Walshe@VoltaicResources.com

WEB/MEDIA







www.VoltaicResources.com

Voltaic VSR

voltaic-strategic-resources